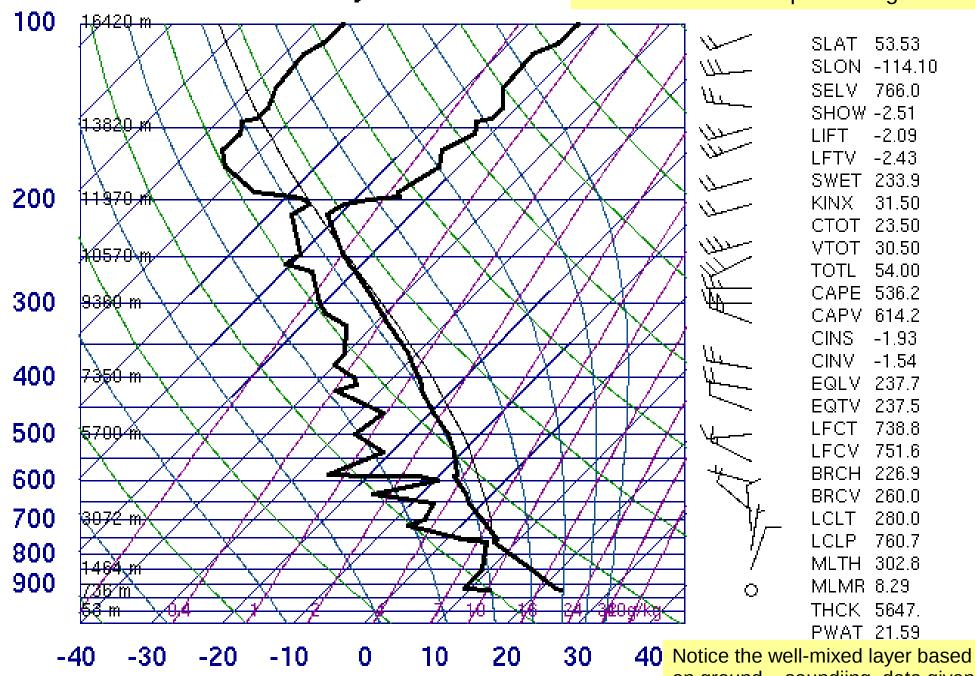


## 71119 WSE Edmonton Stony Plain

## Find the LCL and LFC Shade in the area representing CAPE

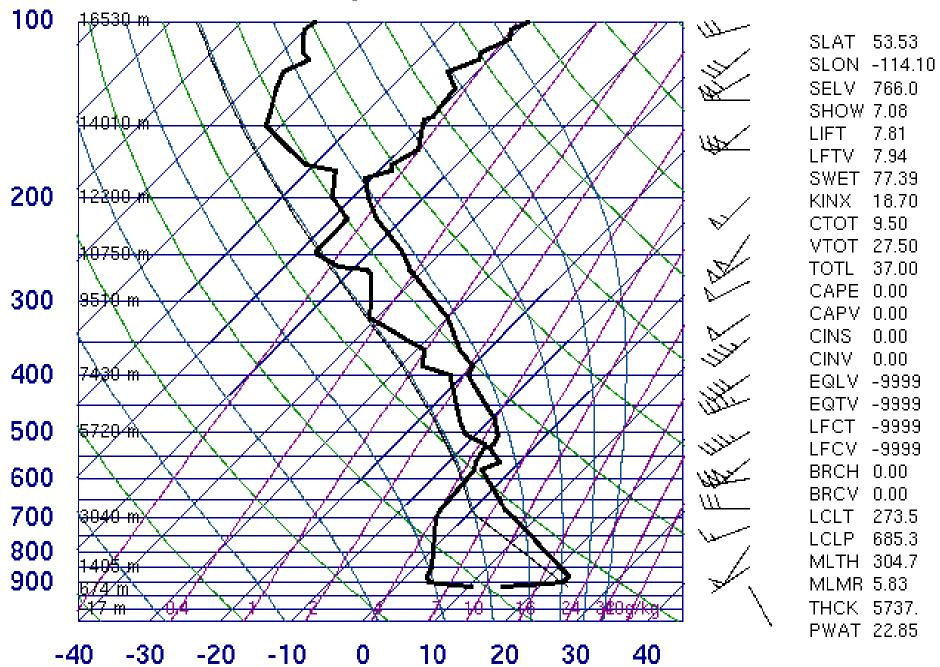


00Z 11 Aug 2011

University of Wyoming over

on ground – soundiing data given

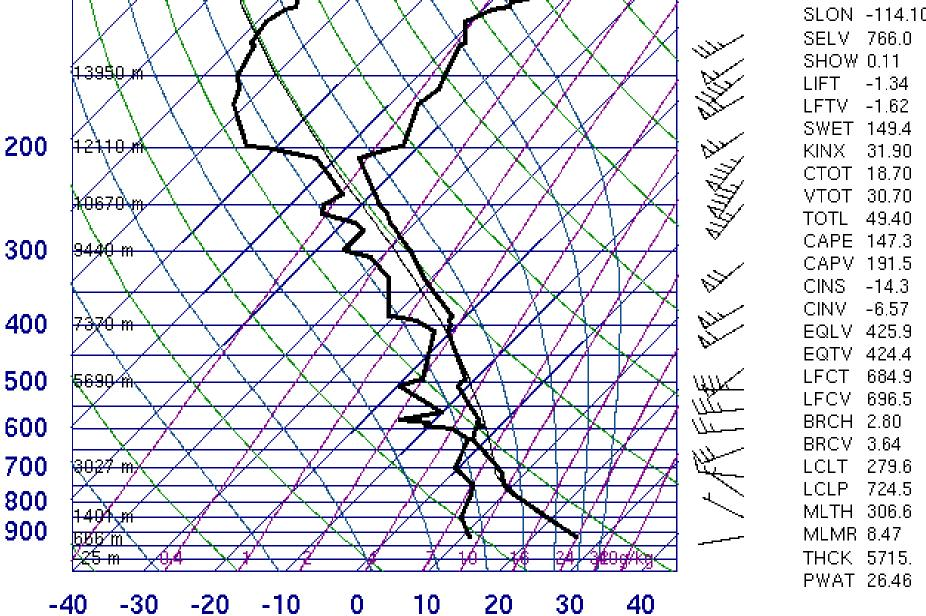
## 71119 WSE Edmonton Stony Plain



12Z 22 Aug 2011

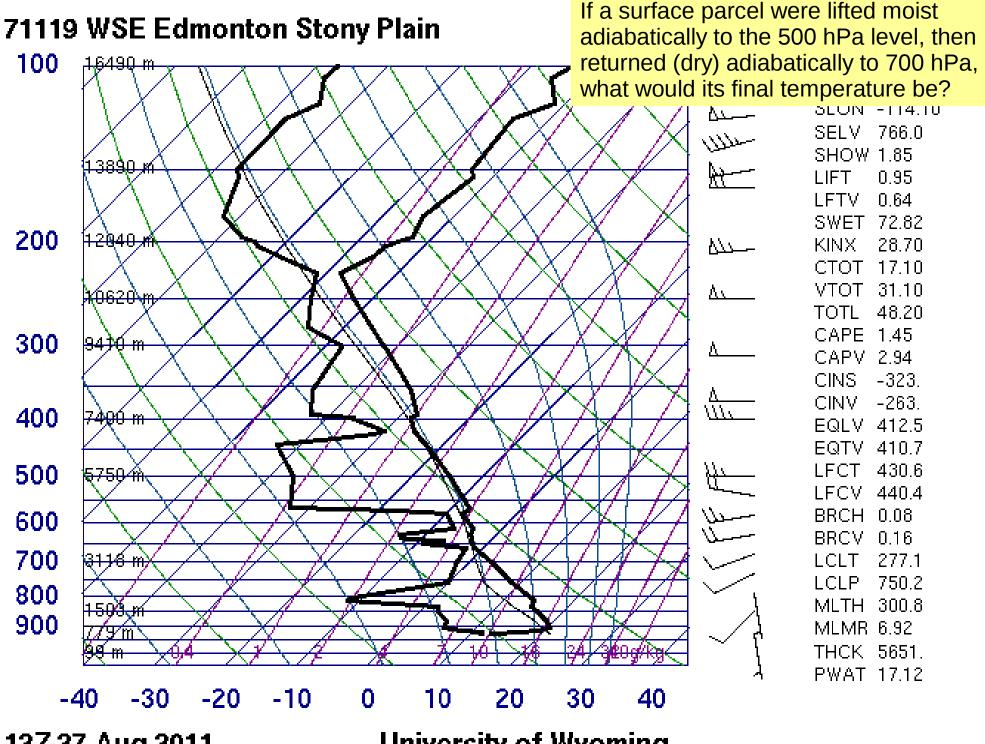
University of Wyoming

## Find the LCL and LFC 71119 WSE Edmonton Stony Plain Shade in the area representing CAPE <u>}</u> 100 SLAT 53.53 SLON -114.10 SELV 766.0 SHOW 0.11 139**5**0 m LIFT -1.34LFTV -1.62 SWET 149.4 200 1<del>12110 m</del> KINX. 31.90 CTOT 18.70 VTOT 30.70 TOTL 49.40 CAPE 147.3 <del>9440 m</del>



00Z 23 Aug 2011

University of Wyoming



12Z 27 Aug 2011

University of Wyoming

